


Volume 21 Issue 1 2021/2022



Published by Washington Agriculture in the Classroom





Today's Children...**Tomorrow's Leaders**

ag•ri•cul•ture (ag´r⁹´ kul´ch⁹r), n. growing plants and animals for food and other uses

AGRICULTURE IS EVERYWHERE Can you have an AG-FREE DAY? NO WAY

All the food we eat, the cotton t-shirts and jeans we wear, leather shoes, lumber for our houses and furniture, soap, glue, many medicines, tires, books we read, and thousands of other things we use in our daily lives come from agriculture. Much of agriculture is growing and harvesting plants. We cannot live without plants. They provide all the food we eat-either directly as crops, or indirectly as food for animals. They also make the oxygen we breathe, clean carbon dioxide from the air, cool our surroundings, and prevent soil from eroding. People in agriculture grow all sorts of plants, raise animals, and manage forests --- all things humans use for food, clothing, shelter, even fuel.

<u>Think & Discuss</u>

If we had no farmers, how would your life be different?



Washington produces every native North American Fruit that is grown commercially in the U.S. Three are blueberries, blackberries, and Concord grapes. Can you name the fourth? (Hint:You may eat them with turkey and dressing.)

Agriculture is Science and Technology

Agriculture is the nation's largest industry. It is everywhere, and so are more than 250 different ag careers. The ag industry consists of about 24 million people who produce, process, transport, sell, and trade the nation's food and fiber. Fewer than 2 million people are actually farmers. America's farmers are the world's most productive. They produce 16% of the total world food production on just 10% of the world's land. U.S. farmers grow more food using fewer resources than ever before. Growers produce the raw products and other people turn them into the things we eat and use every day. Consider all the jobs from farm to your table, closet, or fuel tank. Explore Ag careers at <u>www.agriculture.purdue.edu/USDA/careers</u>

Washington farmers produce over **300** different commodities



WASHINGTON STATE DEPARTMENT OF AGRICULTURE | 1111 WASHINGTON ST SE, OLYMPIA, WA 98504-2560 | AGR.WA.GOV

Washington's Top Five

Hints:

- Roundish, crispy fruit, red, green or yellow
- Beverage produced by cows
- Grain most often consumed by humans
- Vegetable that grows underground; mashed-baked-fried-chipped
- Animals that produce steaks and burgers

AEXJ	А	Е	А	S
PLND	Ν	0	Е	U
P T C L	Т	0	W	В
LTOK	Т	Т	Х	1
EARA	Ρ	А	Т	S
S C T D	Ρ	Е	S	D
YOAF	0	Н	G	Υ
PKLI	Μ	W	Т	U



Draw a line from the hint to the food group on My Washington Plate where it belongs.

WOW – Each of Washington's top five are represented in a food group!!

2

AG DEPENDS ON CLIMAT

Climate depends mainly on latitude. Latitude governs the angle of the suns rays, length of day, and even prevailing winds. Washington lies between 45° North and 49° North. That puts it in the temperate climate zones (between 30° and 60° latitude). Our basic zones are Maritime and Steppe. Maritime is generally along coasts and has large amounts of rainfall and moderate temperatures. The Steppe Zone is located inland with an average rainfall of 10 - 20 inches. It has hot summers and cold winters. Within the Steppe Zone, Washington has two other zones: Desert, which has less than 10

49°

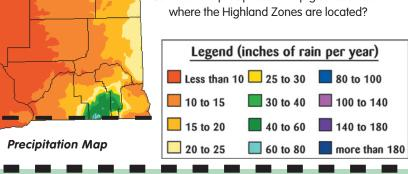
46'

latitude

latitude

inches of rainfall, and the Highlands. The Highlands Zone is found in any mountainous area and temperature and precipitation vary with elevation, not latitude. Our different climate areas are a main reason our state produces such a wide variety of crops. Use the precipitation map to help answer the questions.

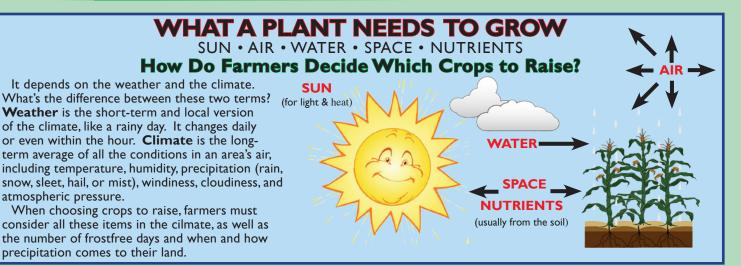
- 1. Outline Washington's wettest area. It is really a rain forest!
- 2. Which side of the Cascade Mountains gets the most rain? West or East?
- Where is the Maritime Zone? Where is the Steppe Zone?
- 4. Most of the wheat is grown in Eastern Washington. Does that crop need a lot of rain?
- 5. Draw a circle around the desert. Why is this area our most productive agricultural region in the state? Hint: take a peek at page 4
- 6. Does this precipitation map give clues about where the Highland Zones are located?



The Rain Shadow

Some parts of Washington receive over 100 inches of rain each year. As moist air from the ocean blows east it must rise over our mountain ranges. The air cools as it rises. Cold air cannot hold as much moisture so the clouds must release their moisture in the form of precipitation (rain, sleet, snow, or hail). This results in an area that receives less precipitation on the other side of the mountains (the rain shadow). Where are the rain shadow areas West of the Cascades?





3

PUGET SOUND **LOWLANDS**

Most of our urban population is concentrated in this region. There is rich soil in these lowlands that stretch from the Puget Sound to the base of the Cascades. This area is perfect for that fabulous milk maker, the dairy cow, as well as for raspberries, vegetable seed, produce, tulips, nursery products, and shellfish.





The climate, physical features, and geography cha you cross Washington, dividing our state into distin regions.

How many regions are there? How many counties does our state have?

Juan

Thurston

Cowlitz

Clark

Lewis

Clallam

Grays Harbor

Jefferson

Pacific

Wahkiakum

Island

We also have deep-water ports. Place the ports of Seattle, Tacoma, Vancouver, Longview, Grays Harbor, and Port Angeles on the map below.

Whatcom

Skagit

Snohomis

King

Pierce

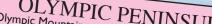
Skamania

Chela

Kittitas

Yakima

Klickitat



OLYMPIC PENINSULA The Olympic Mountains provide timber and recreation. Forest products like an evergreen shrub named salal, are collected and shipped nationwide to florists. Lavender is a favorite floral

CASCADE MOUNTAINS

The Cascades have spectacular peaks and lots of timber and recreation areas. The lower elevations provide grazing areas for cattle as well as land that grows timothy hay and apples.

WILLAPA HILLS The coastal hills are ideal for growing Christmas Trees. Trees are harvested in the fall and bundled in large

stacks. This region also produces cranberries, oysters,

and is home to many farmers markets and community

supported agriculture (CSA) operations.

COLUMBIA BASIN The dry region east of the Cascades is a huge lava plateau with rich soils. The heart of the basin receives less than 10 inches of precipitation yet this region is our most productive agricultural region. The reason is **irrigation**. The Columbia River and its tributaries provide water for a region that has ideal conditions for alfalfa, potatoes, corn, mint, grapes, apples, cherries, and many other crops.

Change as Estinct Stinct Stinc

ts

vs

hills between the Cascades on the west, and the Rocky Mountains to the east. Here beef cattle graze among another valuable renewable resource, trees. Trees provide paper, pencils, furniture, and houses. This region also grows a variety of fruit trees.



BLUE MOUNTAINS

The Snake River skirts around the Blue Mountain Range in the southeast corner of our state before it feeds into the Columbia River. Cattle graze among sagebrush and timber. Wheat, barley, asparagus, onions, green peas, and grapes are grown here. This region also boasts the most inland seaport serving the **Pacific Rim** at Lewiston-Clarkston.

~ Hooray! Washington is #1~

Washington leads the nation in the production of several crops (2020 crop data). Identify the counties or regions that are named below.

(1) Hops -71.4% – Hops are used to flavor beer. The Yakima valley produces three-fourths of the state's hops. The dry climate along with lots of irrigation water from the Yakima River create ideal conditions for this crop. www.usahops.org (2) Mint Oil – 67.9% spearmint oil – Grant and Adams Counties lead the state in production of mint. Every pound of oil will flavor 30,000 sticks of gum or 1000 tubes of toothpaste.

(3) Apples–67.4% – Apples are the crop that consumers most often link with Washington State. Five areas all share ideal growing conditions -- weather, soil, and water. These areas can be seen at www.bestapples.com/growers/regions/ index.shtml (Okanogan, Lake Chelan, Wenatchee Valley, Columbia Basin, and Yakima Valley)

(4) Sweet Cherries – 62.1% – Cherries are one of the fastest maturing fruits. In just 60 days blossoms mature into sweet and tasty fruit. They are picked, packed, and shipped to markets in the U.S. and more than 42 countries around the world. Leading cherry counties are Yakima, Grant, Chelan, Benton, and Okanogan. www.nwcherries.com

(5) Pears - 51.6% - The pear has been grown by man for more than four thousand years. Washington pears are picked by hand and are prized for their flavor and long storage life. Yakima County has the most acres of pears, followed by Chelan, Okanogan, Grant, and Douglas Counties. www.usapears.com
(6) Blueberries - 25.9 %, - Washington blueberry acreage has increased

steadily in the last 10 years. We now grow 6 times more than 10 years ago. About 70% of the crop that is processed is picked by machine. The 30% fresh crop is picked by hand.

AND Washington Agriculture is:

Number 3

U.S. Producer of:

DRIED PEAS

(7) Clams – 56.6% – Washington leads the country in production of clams. Farmers use the tidal flats as their fields of production.

Number 2

U.S. Producer of:

APRICOTS

ASPARAGUS

LENTILS GRAPES ONIONS POTATOES PEPPERMINT OIL ALL RASPBERRIES Make Your Own Bar Graph: (using the crop percentages given above) WE ARE #1! 100 90 80 Cherries Pears CLAMS PEARS 昺 APPLES CHERRIES SPEARMINT Apples Mint Hop Clams Cone Blueberries

Did you know?

Washington's 35,500+ farms power a diverse agricultural economy! The state's food processing industry generates 20.1 billion dollars and the agriculture production generates approximately 10 billion and provides 160,000 jobs in Washington! 95% of Washington farms are family owned.



TWO MAJOR RIVERS **IN WASHINGTON** COLUMBIA RIVER SNAKE RIVER

Washington is blessed with great soil and climate for growing diverse agricultural products. That's not all! Our river resources and ocean ports help us move agricultural and other materials throughout the Pacific Rim at an affordable cost. That means that wheat trucked from Montana and potatoes grown in Idaho, as well as products from our own state, can travel by water to ports around the globe.

A Water Stairwav

The Columbia and Snake Rivers form a highway for boats and barges. This could not happen without a series of 8 locks and dams that make a stairway in the river. Between the port of Clarkston and the Pacific Ocean the rivers drop over 700 feet. Like a water stairway, the locks allow boats to move up and down the rivers.

BELLINGHAM PORT ANGEL SEATTLE TACOMA MPIA GRAYS HARBOR (11)RIVER 10 CLARKSTON LONGVIEW TRI-CITIES COLUMBIA RIVER VANCOUVER 🛠 = DEEP WATER PORT 2 THE COLUMBIA AND SNAKE RIVERS' LOCK AND DAM SYSTEM. 9 8 LOWER GRANITE (6) LITTLE GOOSE (5 LOWER 3 4 EL 738 ICE HARBOR EL. 638 MONUMENTAL 1 (2) MCNARY THE JOHN DAY EL. 440 EL. 540 EL. 340 ASTORIA BONNEVILLE DALLES EL. 265 EL. 72' EL. 160' SEA LEVEL COLUMBIA RIVER SNAKE RIVER

Rivers Also Provide Power, **Irrigation and Recreation**



irrigation, flood control, recreation, and fish passage. (10) Priest Rapids (12) Rock Island (13) Rocky Reach

(11) Wanapum

(16) - Grand Coulee Dam

No dam is more important to agriculture than the Grand Coulee Dam. It provides water to the huge Columbia Basin Project that irrigates over half a million acres. In addition to watering land that was formerly desert, the project created another half million acres of wetlands, wildlife habitat, and lakes for recreation. Amazingly the project uses less than 2% of the yearly flow of the Columbia.

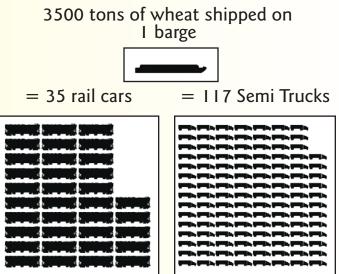
THINK AND DISCUSS

Name three renewable energy sources. Why is hydroelectric energy the most reliable? Should we add more hydropower generators to reduce our dependence on fossil fuels? What is the difference between a lock and a dam?

That's A Lot of Wheat!

GATEWAY THE PACIFIC ===

In 2018, Washington farmers produced 9,192,600,000 pounds of wheat. How many tons is that? Nearly 85% of the crop is exported. Barges are the most efficient transportation to deep water ports.



The dams numbered 10-

16 on the map do not have

produced as water moves

(14) Wells

(15) Chief Joseph

WHY DON'T PEARS FLOAT?



Unlike other common fruits like apples or oranges, pears do not float in water. Can you explain why?

As a class activity bring different fruits to class and compare their density to other things in your classroom.

WASHINGTON IS PERFECT PEAR COUNTRY

Together Washington and Oregon grow 75% of the U.S. pear crop. Our state ranks Ist and Oregon 2nd in total production. Why?

Because our rich volcanic soil, abundant water, warm days and cool nights provide ideal growing conditions for this tree fruit.

Fast Fact: Pears are one of the few fruits that don't ripen on trees. They are picked and delivered to stores before they ripen. To ripen at home, place in a paper bag at room temperature. Test by pressing gently near the stem. If it gives to gentle pressure, it is sweet, juicy and ready to eat. Store ripe pears in the refrigerator.



Potatoes

Washington farmers produce more potatoes per acre than any other region in the nation. Idaho still produces more potatoes than Washington because they have more acres planted. Not only do we have rich volcanic soil and abundant irriga-

tion water, Washington has a great climate for potatoes. Because of our latitude, we enjoy long daylight hours in the summer. Long, sunny summer days give better production. The more sunlight a potato plant absorbs, the more potatoes it produces. We have a longer growing season than other potato producing areas (150 to 190



Potato harvesters are complicated machines that must dig the potatoes out of the ground, separate potatoes from other plant material, dirt, and rocks. Harvesters must do all this while being gentle enough to prevent bruising.

frost free days in the Columbia Basin). Our temperatures are ideal (warmer in the early spring when the potatoes are



planted to encourage faster sprouting; not too hot in May and early June when the plant sets the potatoes; and warm days but cool nights during July and August when the potatoes enlarge). Farmers are able to provide the exact water and nutrients that the potato plant needs through electronically controlled irrigation systems. Washington farmers average 61,500# per acre compared to a national average of 41,400# per acre.

Livestock: An Important Part of Agriculture

Cattle, sheep and goats play a very important role in converting solar energy to human food. They eat things people don't eat and turn them into nutritious high-protein foods.

• Livestock graze on land that is not useful for growing crops, including forest land.

• Livestock are great recyclers. They eat waste from food processing that would otherwise be thrown way. They can turn sugar beet pulp, corncobs, culled potatoes, cottonseed and even apple cores into meat, milk and fertilizer!

• Grazing improves grass by promoting new growth to the plants, controlling brush, and fertilizing with animal manure.





Career Corner

Become a Relationship Manager

At Northwest Farm Credit Services, a relationship manager, or RM, works with farmers and others working in agriculture who must pay for many things before they sell their crops – like land, seed, fertilizer and equipment. RMs help people borrow money for their farms and equipment, and even their homes in some cases. Every day as an RM can look a little different. RMs visit their customers in the field to see how things are going and talk about their business. Or they're in the office, meeting with customers at their branch and working with other team members to best serve their customers. To be a true trusted advisor, an RM must stay up to date on subjects such as markets and prices for their customers' crops, and technology and the best farming practices for their customers' operations. Relationship managers help their customers make good business decisions, like whether to purchase more land or plant more crop.



They must be good at analyzing details, connecting with people, and have a strong interest in agriculture. Life is never boring for a relationship manager.

Corner

Company Highlight

What would you do without agriculture?

If you eat, you can thank a farmer, or rancher, or fisherman. If you use a pencil or write on paper, you can thank a forester. Was wood used to build your home? If so, you can thank a forester for that, too! More than 300,000 people in Washington state grow our food, protect our forests and process their harvest so that we can live well. Sales of agricultural products add almost \$59 billion to our state's economy. (For \$59 billion, you can build almost 509 Disneylands!)



To help farmers, ranchers, fishermen and foresters run and grow their businesses; Northwest Farm Credit Services supports them with reliable, consistent credit and financial services. Northwest FCS is part of the Farm Credit System, which was created to serve farmers and ranchers by the U.S. Congress more than 100 years ago. And because it's a cooperative, farmers, ranchers, fishermen and foresters are customer-members of Northwest FCS.

Do you know someone who works in agriculture?

Visit the Washington Ag in the Classroom web site at:

http://www.waic.net/



My First Reference Book About Food

Library

This book traces the production of food from the farm to our fork. Readers learn where fruits and vegetables grow, visit a dairy where milk is produced,

learn about eggs and meat which come from animals, and see how wheat is processed into flour to bake cakes or make pasta. Visit: www.myamericanfarm.org to play on-line games and explore fun family activities. It's all about agriculture.



October is "National Farm to School Month"! On October 6, schools across Washington State will be participating in Taste Washington Day! Check it out at: agr.wa.gov/farmtoschool