

Ag@School

Volume 18, Issue 1 2018/2019

Published by Washington Agriculture in the Classroom



Agriculture - From Field to Table



Imagine you are a truck driver and your office is in Seattle. Your boss gives you the following work schedule. Trace your driving route on the map. In the blanks, write the name of the highway you would use to get to that stop and how many miles you traveled.

- 1. Pick up raspberry jam at processor in Everett. Highway _____ for about _____miles
- 2. Pick up fresh apples at fruit packing plant in Wenatchee. Highway _____ for about ____ miles
- 3. Deliver the apples and the jam to a supermarket in Spokane. Highway _____ for about ____ miles
- 4. Pick up a load of wheat flour near Pullman. Highway _____ for about____miles
- 5. Drop off flour in Pasco; pick up sweet corn. Highway ____&___ for about ____ miles

- 6. Deliver corn to processing plant in Ellensburg.

 Highway _____& for _____miles
- 7. Pick up hay and deliver to port of Seattle for shipment to Japan. Highway _____ for about miles
- 8. What is the total number of miles traveled?
- 9. How many different highways did you travel?

10. How many cities did you visit?_____

Answers: 1. 5,30 2. 2, 125 3. 2, 200 4. 195, 75 5. 195, 26, 395, 135 6. 82, 90, 120 7. 90, 110 8. 795 9. 10 10.7







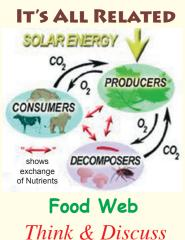


Today's Children...**Tomorrow's Leaders**

ag•ri•cul•ture (ag'r⁹' kul'ch⁹r), n. growing plants and animals for food and other uses

AGRICULTURE IS EVERYWHERE

Agriculture starts with the growing and harvesting of food, fibers, forests, and flowers. **Agriculture is important** to each of us because we all eat food. Not only do farms and ranches produce the food we eat, but also the cotton t-shirts and jeans we wear, leather shoes, and important ingredients for the fuel for our cars, soap, glue, many medicines, tires, books, and thousands of other things we use in our daily lives. Much of agriculture is growing and harvesting plants. We cannot live without plants. As you can see in the food web below, plants provide all the food we eat-either directly as crops, or indirectly as food for animals. They also make the oxygen we breathe, clean carbon dioxide from the air, cool our surroundings, and prevent soil from eroding. People in agriculture grow all sorts of plants, raise animals, and manage forests--- all things humans use for food, clothing, shelter, even fuel.



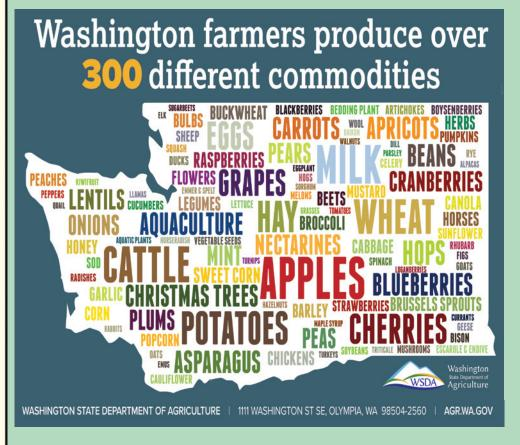
If we had no farmers, how would

your life be different?

Agriculture is Science and Technology

Agriculture is the nation's largest industry. It is everywhere, and so are more than 250 different ag careers. The ag industry consists of about 24 million people who produce, process, transport, sell, and trade the nation's food and fiber. Fewer than 2 million people are actually farmers. America's farmers are the world's most productive. They produce 16% of the total world food production on just 10% of the world's land. US farmers grow more food using fewer resources than ever before. Growers produce the raw products and other people turn them into the things we eat and use every day. Consider all the jobs from farm to your table, closet, or fuel tank. Explore Ag careers at www.agriculture.purdue.edu/USDA/careers

AGRICULTURE Is Your Food and Much More!



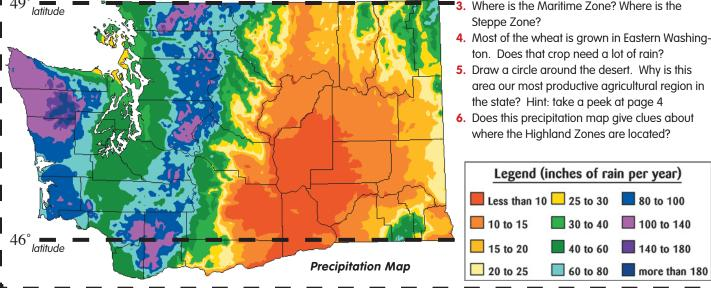
Food comes from farms. Farmers and ranchers grow crops and animals to feed you and many others around the world. In the USA we enjoy the safest, most abundant, least expensive food supply in the world. Washington state is second only to California in the diversity of agricultural commodities produced.

G DEPENDS

Climate depends mainly on latitude. Latitude governs the angle of the suns rays, length of day, and even prevailing winds. Washington lies between 45° North and 49° North. That puts it in the temperate climate zones (between 30° and 60° latitude). Our basic zones are Maritime and Steppe. Maritime is generally along coasts and has large amounts of rainfall and moderate temperatures. The Steppe Zone is located inland with an average rainfall of 10 - 20 inches. It has hot summers and cold winters. Within the Steppe Zone, Washington has two other zones: Desert, which has less than 10 inches

of rainfall, and the Highlands. The Highlands Zone is found in any mountainous area and temperature and precipitation vary with elevation, not latitude. Our different climate areas are a main reason our state produces such a wide variety of crops. Use the precipitation map to help answer the questions.

- 1. Outline Washington's wettest area. It is really a rain forest!
- 2. Which side of the Cascade Mountains gets the most rain? West or East?
- Where is the Maritime Zone? Where is the Steppe Zone?
- 4. Most of the wheat is grown in Eastern Washington. Does that crop need a lot of rain?
- area our most productive agricultural region in
- where the Highland Zones are located?



Shadow




Some parts of Washington receive over 100 inches of rain each year. As moist air from the ocean blows east it must rise over our mountain ranges. The air cools as it rises. Cold air cannot hold as much moisture so the clouds must release their moisture in the form of precipitation (rain, sleet, snow, or hail). This results in an area that receives less precipitation on the other side of the mountains (the rain shadow). Where are the rain shadow areas West of the Cascades?





Washington's Top Five



Hints:

- Roundish, crispy fruit, red, green or yellow
- · Beverage produced by cows
- Grain most often consumed by humans
- Vegetable that grows underground; mashed-baked-fried-chipped
- Animals that produce steaks and burgers

Draw a line from the hint to the food group on My Washington Plate where it belongs. WOW - Each of Washington's top five are represented in a food group!



Most of our urban population is concentrated in this region. There is rich soil in these lowlands that stretches from the Puget Sound to the base of the Cascades. This area is perfect for that fabulous milk maker, the dairy cow, as well as for raspberries, vegetable seed, produce, tulips, nursery products, and shellfish.

Grown In W

The climate, physical features, and geography cha you cross Washington, dividing our state into distin regions.

How many regions are there? How many counties does our state have?

We also have deep-water ports. Place the ports of Seattle, Tacoma, Vancouver, Longview, Grays Harbor, and Port Angeles on the map below.

Island

Thurston

Cowlitz

Lewis

Clallam

Grays Harbor

Jefferson

Pacific

Wahkiakum

Whatcom

Skagit

Snohomis

King

Pierce

Skamania

Klickitat

OLYMPIC PENINSULA

The Olympic Mountains provide timber and recreation. Forest products like an evergreen shrub named salal, are collected and shipped nationwide to florists. Lavender is a favorite floral

CASCADE MOUNTAINS

The Cascades have spectacular peaks and lots of timber and recreation areas. The lower elevations provide grazing areas for cattle as well as land that grows timothy hay and apples.

WILLAPA HILLS

The coastal hills are ideal for growing Christmas Trees. Trees are harvested in the fall and bundled in large stacks. This region also produces cranberries, oysters, and is home to many farmers markets and community supported agriculture (CSA) operations.

COLUMBIA BASIN

The dry region east of the Cascades is a huge lava plateau with rich soils. The heart of the basin receives less than 10 inches of precipitation yet this region is our most productive agricultural region. The reason is irrigation. The Columbia River and its tributaries provide water for a region that has ideal conditions for alfalfa, potatoes, corn, mint, grapes, apples, cherries, and many other crops.

Vashington change as

istinct

OKANOGAN HIGHLANDS

The Okanogan Highlands are rugged foothills between the Cascades on the west, and the Rocky Mountains to the east. Here beef cattle graze among another valuable renewable resource, trees. Trees provide paper, pencils, furniture, and houses. This region also grows a variety of fruit trees.



BLUE MOUNTAINS

The Snake River skirts around the Blue Mountain Range in the southeast corner of our state before it feeds into the Columbia River. Cattle graze among sagebrush and timber. Wheat, barley, asparagus, onions, green peas, and grapes are grown here. This region also boasts the most inland seaport serving the **Pacific Rim** at Lewiston-Clarkston.

~ Hooray! Washington is #1~

Washington leads the nation in the production of several crops (2017 crop data). Identify the counties or regions that are named below.

(1) Hops -75.4% – Hops are used to flavor beer. The Yakima valley produces three-fourths of the state's hops. The dry climate along with lots of irrigation water from the Yakima River create ideal conditions for this crop. www.usahops.org

(2) Mint Oil – 75.1% spearmint oil – Grant and Adams Counties lead the state

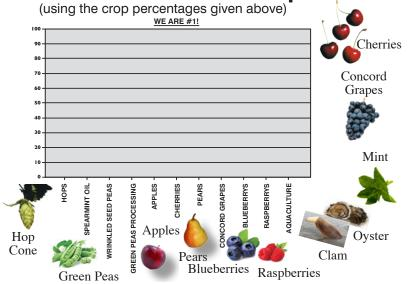
in production of mint. Every pound of oil will flavor 30,000 sticks of gum or 1000 tubes of toothpaste.

(3) Peas - Wrinkled Seed Peas 69.7%, Green Peas for Processing 28.5% – Wrinkled-seed peas are sweeter than smooth seeded peas. We grow the pea seed for next year's gardens and fields.

Green peas are vegetables marketed fresh, canned, or frozen. Peas are grown in Whitman, Spokane, Garfield, Asotin, Grant, Adams, Benton, and Franklin Counties.

- 4) Apples–65.8% Apples are the crop that consumers most often link with Washington State. Five areas all share ideal growing conditions -- weather, soil, and water. These areas can be seen at www.bestapples.com/growers/regions/index.shtml (Okanogan, Lake Chelan, Wenatchee Valley, Columbia Basin, and Yakima Valley)
- 5 Sweet Cherries 60.0% Cherries are one of the fastest maturing fruits. In just 60 days blossoms mature into sweet and tasty fruit. They are picked, packed, and shipped to markets in the U.S. and more than 42 countries around the world. Leading cherry counties are Yakima, Grant, Chelan, Benton, and Okanogan. www.nwcherries.com
- (6) Pears 42.9% The pear has been grown by man for more than four thousand years. Washington pears are picked by hand and are prized for their flavor and long storage life. Yakima County has the most acres of pears, followed by Chelan, Okanogan, Grant, and Douglas Counties. www.usapears.com
- (7) Grapes Concord Grapes 41.9%, Concord grapes are used to make grape juice, jams, and jellies. All these grapes are harvested by machine. Yakima, Benton, and Franklin Counties grow the most concord grapes.
- 8 Blueberries 22.5 %, Washington blueberry acreage has increased steadily in the last 10 years. We now grow 6 times more than 10 years ago. About 70% of the crop that is processed is picked by machine. The 30% fresh crop is picked by hand.
- (9) Red Raspberries 85% Washington leads the county in producing red raspberries for processing. The Puget sound lowlands provides the perfect climate for berry production.
- 10 Aquaculture 45.4% Washington leads the country in production of clams and oysters. Farmers use the tidal flats as their fields of production.

Make Your Own Bar Graph:



Did you know?

Washington's 35,900+ farms power a diverse agricultural economy!

The state's food processing industry generates 20.1 billion dollars and the agriculture production generates 10.6 billion and provides 164,000 jobs in Washington! 95% of Washington farms are family owned.

TWO MAJOR RIVERS IN WASHINGTON

COLUMBIA RIVER
SNAKE RIVER

Washington is blessed with great soil and climate for growing diverse agricultural products. That's not all! Our river resources and ocean ports help us move agricultural and other materials throughout the Pacific Rim at an affordable cost. That means that wheat trucked from Montana and potatoes grown in Idaho, as well as products from our own state, can travel by water to ports around the globe.

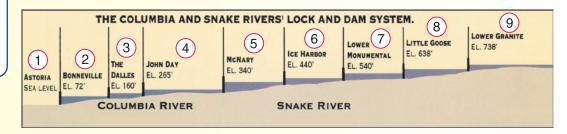
A Water Stairway

The Columbia and Snake Rivers form a highway for boats and barges. This could not happen without a series of 8 locks and dams that make a stairway in the river. Between the port of Clarkston and the Pacific Ocean the rivers drop over 700 feet. Like a water stairway, the locks allow boats to move up and down the rivers.



GATEWAY THE PACIFIC





Rivers Also Provide Power, Irrigation and Recreation



irrigation, flood control, recreation, and fish passage.

- (10) Priest Rapids
- 12 Rock Island
- (11) Wanapum
- (13) Rocky Reach
- (14) Wells
- (15) Chief Joseph

The dams numbered 10-

16 on the map do not have

locks for boat passage

but they do provide very

inexpensive, renewable

hydro-electric power is

produced as water moves

through the dams. Dams are also important for

important benefits. Clean,

(16) - Grand Coulee Dam

No dam is more important to agriculture than the Grand Coulee Dam. It provides water to the huge Columbia Basin Project that irrigates over half a million acres. In addition to watering land that was formerly desert, the project created another half million acres of wetlands, wildlife habitat, and lakes for recreation. Amazingly the project uses less than 2% of the yearly flow of the Columbia.

THINK AND DISCUSS

Name three renewable energy sources. Why is hydroelectric energy the most reliable? Should we add more hydropower generators to reduce our dependence on fossil fuels? What is the difference between a lock and a dam?



WHY DON'T PEARS FLOAT?

Unlike other common fruits like apples or oranges, pears do not float in water. Can you explain why?

As a class activity bring different fruits to class and compare their density to other things in your classroom.

WASHINGTON IS PERFECT PEAR COUNTRY

Together Washington and Oregon grow 75% of the U.S. pear crop. Our state ranks Ist and Oregon 2nd in total production. Why?

Because our rich volcanic soil, abundant water, warm days and cool nights provide ideal growing conditions for this tree fruit.


Fast Fact: Pears are one of the few fruits that don't ripen on trees. They are picked and delivered to stores before they ripen. To ripen at home, place in a paper bag at room temperature. Test by pressing gently near the stem. If it gives to gentle pressure, it is sweet, juicy and ready to eat. Store ripe pears in the refrigerator.

Life On Earth Depends On Plants

Our food comes from plants, or from animals that eat plants

Plants produce oxygen that we need to breathe in... and also use carbon dioxide that we breathe out 🛣 Plants cool our atmosphere, catch and hold water, and keep the soil from blowing away

Leaves make food for the plant and help the plant breathe. Leaves of green plants contain chlorophyll (KLOR'uh-fill). This green material gives leaves their color and enables them to make their own food. The top and bottom of each leaf are covered with tiny holes. Air comes into the leaf through these holes. Using light for energy, in a process called photosynthesis, chlorophyll combines carbon dioxide from the air, and water to make sugars and starches and to release oxygen back into the air. These sugars and starches are stored in the leaves and stems of the plant. The plant uses them for food and people and animals eat the plants to use the same sugar and starches for food. Complete the chart below with more examples



Parts of the Plant We Eat

Flowers attract bees and insects to pollinate the plant and make seeds so there will be more plants.

Fruit is the plant ovary containing the

Seeds are embryo plants surrounded by a supply of stored food to start the baby plant on its way.

Stems hold up the leaves and flowers. They also carry water and minerals from the roots to the leaves and food away from the leaves. Woody, stiff stems of trees are called trunks. Soft, bendable stems are called stalks (asparagus or celery).

Roots grow down into the earth and soak up water and minerals to feed the plant. They also anchor the plant in place so it will not fall down or blow away. They vary in size and depth by plant type.

	roots	stems	leaves	flowers	fruit	seeds
1	Carrots	Celery	Lettuce	Broccoli	Peaches	Rice
2		*Potatoes	*Onions			*Peanuts
3						
4						
5						

^{*} Potatoes may be a surprise. Potatoes are tubers (short, fleshy underground stems).

Livestock: An Important Part of Agriculture

Cattle, sheep and goats play a very important role in converting solar energy to human food. They eat things people don't eat and turn them into nutritious high-protein foods.

- Livestock graze on land that is not useful for growing crops, including forest land.
- Livestock are great recyclers. They eat waste from food processing that would otherwise be thrown way. They can turn sugar beet pulp, corncobs, culled potatoes, cottonseed and even apple cores into meat, milk and fertilizer!
- Grazing improves grass by promoting new growth to the plants, controlling brush, and fertilizing with animal manure.



^{*} Onions grow underground, but are actually adapted leaves,

^{*} Peanut stems bend over so that the pod matures underground.

Apples are not only Washington's top crop, they represent

20%
of the total value of ag production in the state.

Top 10 Commodities in Washington 1 2 3 4 5 APPLES MILK WHEAT POTATOES CATTLE 6 7 8 9 10 HAY HOPS CHERRIES GRAPES PEARS

Rumpkins Pumpkins

Pumpkins are more than a just a pretty or scary face. They are healthy to eat, have a rich history, and are also used as decorations. Pumpkins are a member of the gourd family, which includes cucumber, honeydew melons, cantaloupe, watermelons, and zucchini. They have been grown in North America for thousands of years and are grown on every continent except Antarctica.



Pumpkins are grown and processed into canned pumpkin and canned pie mixes. Pumpkins can also be grown for decorative reasons. They can range in size from less than one pound to more than 1,000 pounds (The current Guinness world record is 2,009 pounds). A common use for them is to carve them into lack-O-Lanterns, but did you know

that the tradition originated in Ireland with the carving of turnips?

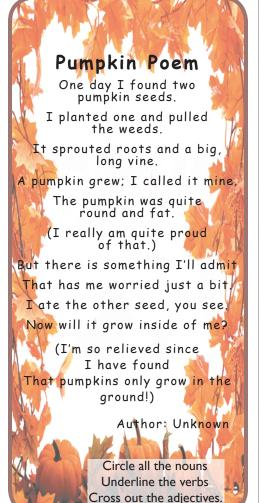
Before corn was a staple food source for the Native Americans they used pumpkins to help them through the winters. They discovered many ways to use the pumpkin in their diets. They would boil, roast, or fry the inner meat. The blossoms were added to soups and the seeds made a tasty snack.

Eating pumpkins can provide your body with Vitamins A, C, K, and E. It is also a good source of other minerals such as magnesium, potassium, and iron. The bright orange color of the pumpkin tells you that it is full of beta-carotene. Beta-carotene is converted to vitamin A in the body, which helps bones, cell development, and also helps promote healthy eyesight.

There are many ways to get pumpkins in your diet or in your home. You can visit a farmer's market, look for them at your local grocery store, or visit a pumpkin patch in your area. Take a look at pickyourown.org for you-pick farms near you.







Ag Library Corner

Visit the Washington Ag in the Classroom web site at: http://www.waic.net/



My First Reference Book About Food

This book traces the production of food from the farm to our fork. Readers learn where fruits and vegetables grow, visit a dairy where milk is produced, learn about eggs and meat which come from animals, and see how wheat is processed into flour to bake cakes or make pasta.

